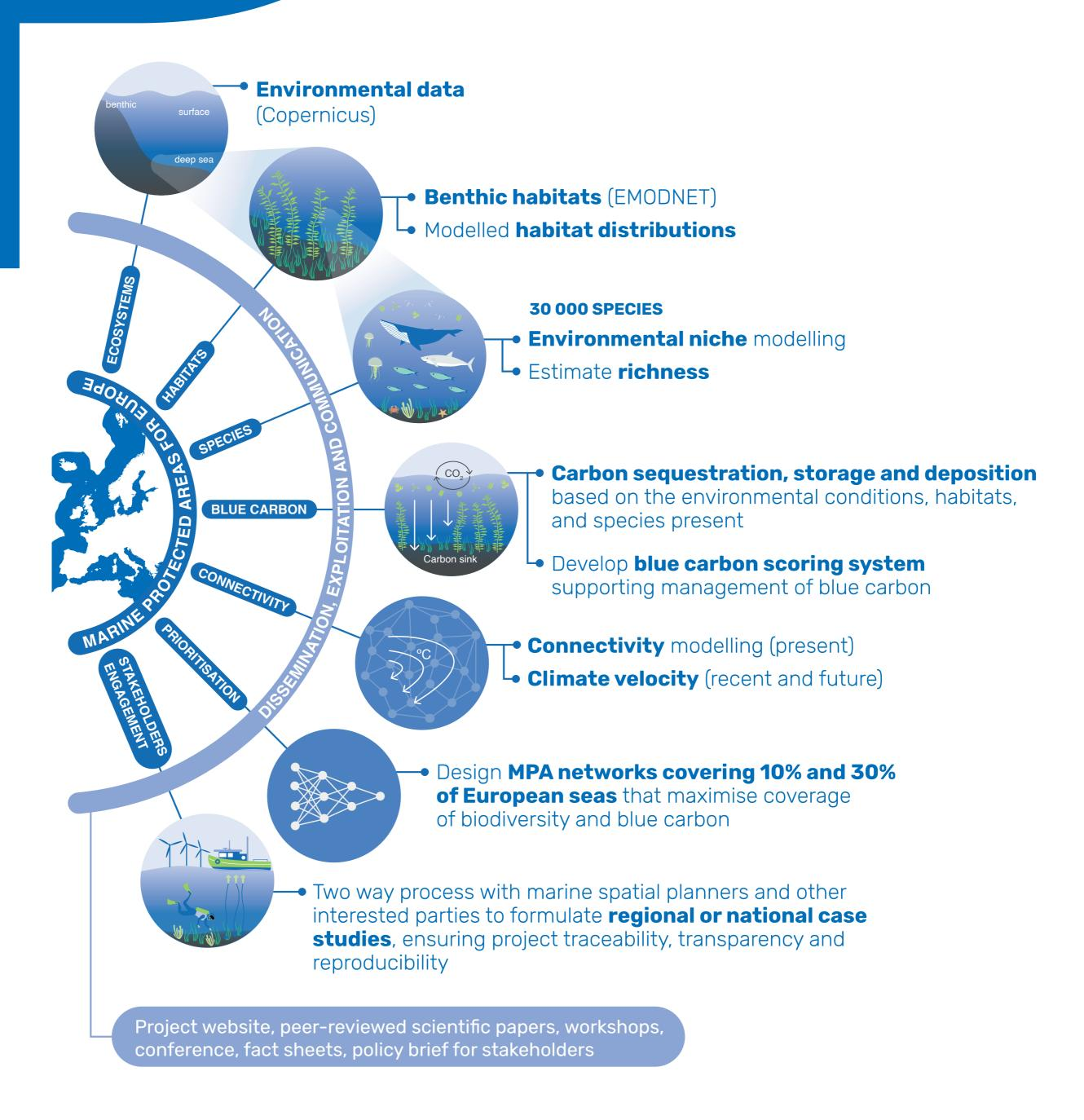


MPA Europe will map optimal locations for **Marine Protected Areas** in **European seas** for a network including high biodiversity of species, habitats, and ecosystems, and blue carbon stores for improving Marine **Spatial Planning** in a changing **climate**.

The project started in January 2023 and will end in April 2026.



Partners

Coordinator























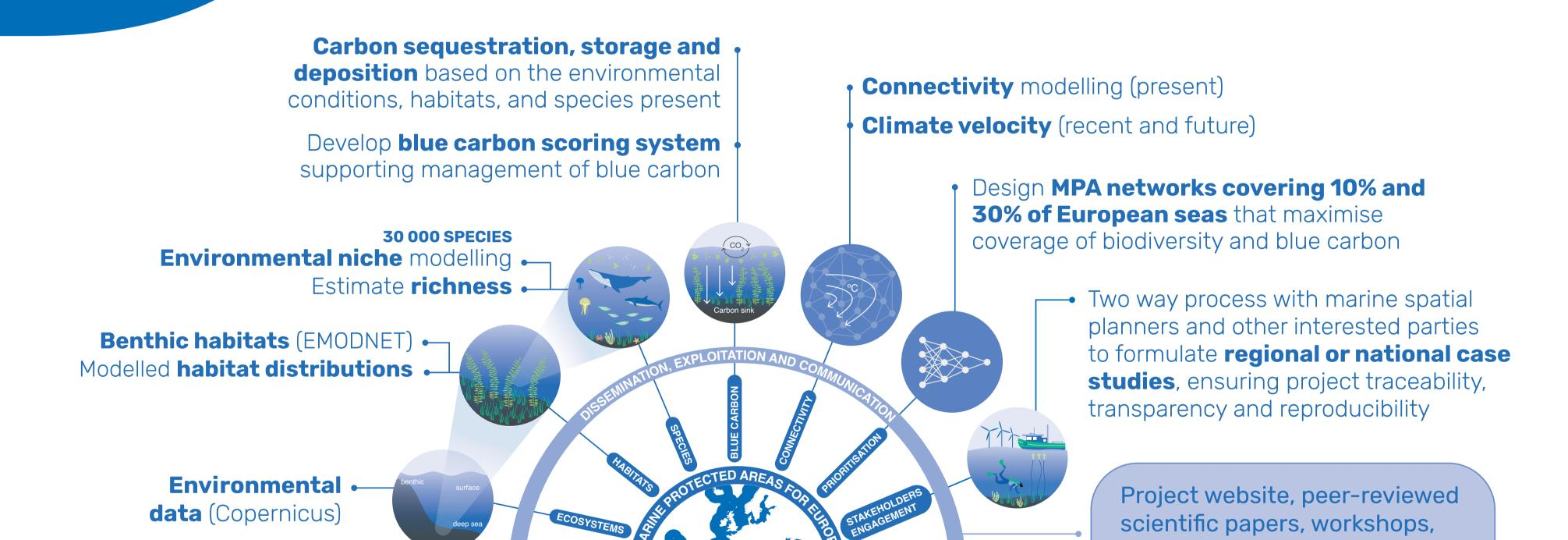




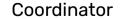


MPA Europe will map optimal locations for Marine Protected Areas in European seas for a network including high biodiversity of species, habitats, and ecosystems, and blue carbon stores for improving Marine Spatial Planning in a changing **climate**.

The project started in January 2023 and will end in April 2026.



Partners



















Grant Agreement 101059988



info@mpa-europe.eu

Co-funded by the European Union. Views and opinions expressed are however those of the authors only and do not necessarily reflect those of the European Union or UK Research and Innovation. Neither the European Union nor the granting authority can be held responsible for them.

conference, fact sheets, policy

brief for stakeholders









